Appendix EDP 4 Photomontages





Page size / Image size (mm) - 841 x 297 / 820 x 240

LAND NORTH OF MOAT ROAD, HEADCORN, KENT

VIEWPOINT 2A - EXISTING







To be viewed at a comfortable arm's length

Page size / Image size (mm) - 841 x 297 / 820 x 240

LAND NORTH OF MOAT ROAD, HEADCORN, KENT

VIEWPOINT 2A - YEAR 1

DATE - 22/09/2023



PHOTOMONTAGE - YEAR 15

To be viewed at a comfortable arm's length

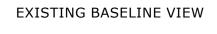
Page size / Image size (mm) - 841 x 297 / 820 x 240

- Type 3 (LI TGN 06/19)

LAND NORTH OF MOAT ROAD, HEADCORN, KENT

VIEWPOINT 2A - YEAR 15







Page size / Image size (mm) - 841 x 297 / 820 x 240

LAND NORTH OF MOAT ROAD, HEADCORN, KENT

VIEWPOINT 2B - EXISTING



PHOTOMONTAGE - YEAR 1



Page size / Image size (mm) $-841 \times 297 / 820 \times 240$

LAND NORTH OF MOAT ROAD, HEADCORN, KENT

VIEWPOINT 2B - YEAR 1

DATE - 22/09/2023



PHOTOMONTAGE - YEAR 15



Page size / Image size (mm) - 841 x 297 / 820 x 240

LAND NORTH OF MOAT ROAD, HEADCORN, KENT

VIEWPOINT 2B - YEAR 15







LAND NORTH OF MOAT ROAD, HEADCORN, KENT


VIEWPOINT 5 - EXISTING



LAND NORTH OF MOAT ROAD, HEADCORN, KENT

VIEWPOINT 5 - WIRELINE










LAND NORTH OF MOAT ROAD, HEADCORN, KENT

VIEWPOINT 5 - YEAR 1

DATE - 22/09/2023







LAND NORTH OF MOAT ROAD, HEADCORN, KENT

VIEWPOINT 5 - YEAR 15



EXISTING BASELINE VIEW

Page size / Image size (mm) - 841 x 297 / 820 x 240

- Type 3 (LI TGN 06/19)

LAND NORTH OF MOAT ROAD, HEADCORN, KENT

VIEWPOINT 8 - EXISTING



EXISTING BASELINE VIEW

- Type 3 (LI TGN 06/19)

Page size / Image size (mm) - 841 x 297 / 820 x 240

LAND NORTH OF MOAT ROAD, HEADCORN, KENT

VIEWPOINT 8 - YEAR 1



EXISTING BASELINE VIEW

Page size / Image size (mm) - 841 x 297 / 820 x 240

- Type 3 (LI TGN 06/19)

LAND NORTH OF MOAT ROAD, HEADCORN, KENT

VIEWPOINT 8 - YEAR 15

Appendix EDP 5 Representative Photoviewpoints (Winter) (edp5739_d012 01 February 2024 GYo/CMy)

Photoviewpoint EDP 1: PRoW KH590 on Site's Southern Boundary

Photoviewpoint EDP 2: Moat Road at Site's South-Eastern Corner

Photoviewpoint EDP 3: New Bovis Development North of the Site

Photoviewpoint EDP 4: Bankfields East of the Site

Photoviewpoint EDP 5: Black Mill Lane West of the Site (1)

Photoviewpoint EDP 6: Black Mill Lane West of the Site (2)

Photoviewpoint EDP 7: PRoW KH618 West of the Site

Photoviewpoint EDP 8: New House Lane

Photoviewpoint EDP 9: PRoW KH589 North of the Site

Photoviewpoint EDP 10: PRoW KH585/583 Junction North-East of the Site

Photoviewpoint EDP 11: PRoW KH596 South of New House Lane

Photoviewpoint EDP 12: PRoW KH622 South of the Site

Photoviewpoint EDP 13: PRoW KH580 near Hearnden Green

Photoviewpoint EDP 14: PRoW KH575 near Little Hawkenbury

Photoviewpoint EDP 15: Stickfast Lane near Little Ulcombe





the environmental three environmental dimension partnership dimension dimens

Height of Camera: 1.6m Distance: 0m

Make, Model, Sensor: Sony A7 MK2, FFS aOD: 11m

Enlargement Factor: 96% @ A1 width Focal Length: 50mm

date drawing number drawn by Checked QA JFr date of the client cl

project title Land North of Moat Road, Headcorn, Kent



Projection: Cylindrical Make, Model, Sensor: Sony A7 MK2, FFS aOD: 88m

Visualisation Type: 1 Enlargement Factor: 96% @ A1 width Focal Length: 50mm

project title Land North of Moat Road, Headcorn, Kent



Make, Model, Sensor: Sony A7 MK2, FFS aOD: 255m
Enlargement Factor: 96% @ A1 width Focal Length: 50mm

Catesby Strategic Land Ltd project title Land North of Moat Road, Headcorn, Kent





Make, Model, Sensor: Sony A7 MK2, FFS a0D: 255m
Enlargement Factor: 96% @ A1 width Focal Length: 50mm

Catesby Strategic Land Ltd project title Land North of Moat Road, Headcorn, Kent